

Co-located with area's largest power center




eutlots at the plaza

CUYAHOGA FALLS, OH



building your future on our history







PROPERTY HIGHLIGHTS

- » Located on Howe Avenue at the entrance to Chapel Hill trade area from Route 8
- » The Plaza at Chapel Hill is Akron's largest power center
- » Densely populated trade area with over 200,000 people residing within five miles

MAJOR TENANTS

- » BJ's Wholesale Club
- » Giant Eagle
- » Burlington Coat Factory
- » Dick's Sporting Goods
- » Jared the Galleria of Jewelry
- » Olive Garden
- » Chick-fil-A

DEMOGRAPHICS

	1 MI. RADIUS	3 MI. RADIUS	5 MI. RADIUS
Population	11,214	86,955	219,357
Households	5,625	38,925	94,705
Average Income	\$48,069	\$60,894	\$61,920



Densely populated trade area with over 200,000 people residing within five miles





Walmart >







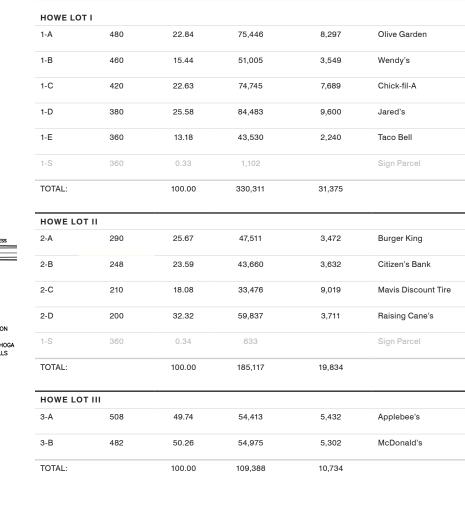






STREET # UNIT # HOWE AVE

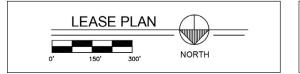
TENANT INFORMATION



LOT SQ. FT. BUILDING SQ. FT.

LESSEE

SHOE CARNIVAL PLAZA CHAPEL HILL EAST, LTD. 18,689 19,0000 19,000 19,000 19,000 19,000 19,000 19,000 19,000 19,000 19,000	2,494.74' 2,494.74' 2,494.74' 2,494.74' 2,494.74' 2,494.74' OWNED BY OTHERS PLAZA CHAPEL HILL, LTD 30,4308 ACRES PLAZA ROADWAY 30' (E.W.)* PLAZA ROADWAY 30' (E.W.)* PLAZA ROADWAY 30' (E.W.)* PLAZA ROADWAY 30' (E.W.)* PLAZA ROADWAY 30' (E.W.)*	SOUTH RING RO	GIANT EAGLE SELECTION OF THE PROPERTY COLD TO THE P
	Olive Garden Wendys Sign Parcel 0253 ACRES TRAFFIC SIGNAL 1,014,24* 2,928.61*	JARED THE Calletin (7 Jovely 1990) 1990 1990 1990 1990 1990 1990 199	tizens Sank Sign Parcel .0143 Acres 746.12' TRAFFIC SIGNAL
	HOW	E AVE. 00	<i>n</i>



Building Number

1 Number of Parking Spaces

Latitude: 41.1188 Longitude: -81.4802

All aspects of the above lease plan, including access points, dimensions, addresses, trade names, etc. are believed to be accurate but remain subject to change at any time without notice.